



TRAILS ON PRIVATE LANDS



Encourage and support public trail access through privatelyowned lands where it can bring community benefits.



WHY IS THIS RECOMMENDED?

- Community input indicates interests in more trails to experience agricultural areas
- ► There are many challenges such as liability, trespass, privacy, potential for damage, Agricultural Land Commission (ALC) considerations
- With efforts and a willing landowner, opportunities may exist

- ► Research urban agricultural trail precedents and practices to consider if and how such trails could exist in West Kelowna and the City's potential role(s)
- ► Where landowners express interest / willingness to permit public access through private lands, collaborate with the landowner to address issues





PARKS & RECREATIONAL TRAILS DESIGN GUIDELINES



Develop West Kelowna Parks & Recreational Trails Design Guidelines to provide clear guidance for parks and trails.

\$\$ \$50K - \$100K

WHY IS THIS RECOMMENDED?

- Design guidelines are a tool that communities use to create a more consistent and coherent parks and trails network
- ► A single guideline document is recommended for both parks and recreational trails

- Develop West Kelowna Parks & Recreational Trails Design Guidelines
- Provide the Design Guidelines to all parties involved in projects that will be maintained by the parks department



WAYFINDING & SIGNAGE



Enhance the wayfinding and signage program to increase community awareness and access to information.

RESOURCING

\$\$
\$50K - \$100K STAFF
INCREASE

WHY IS THIS RECOMMENDED?

- Wayfinding is a key asset to helping users navigate and enjoy the network
- Community input:
 - Positive feedback on current signage, would like more
 - » Improve digital wayfinding information

- Inventory existing signage (part of asset management)
- Develop an online navigation tool
- Develop an updated printready map for brochures and signage
- Complete signage additions or upgrades on an ongoing basis
- Name major trails



TRAIL SAFETY & SECURITY



Undertake improvements to enhance safety and security on recreational trails.



WHY IS THIS RECOMMENDED?

Using recreational trails comes with inherent risks

- Potential safety upgrades might include:
 - » Slope and erosion mitigation
 - » Additional amenities
 - » Guidelines to reduce user conflict
 - » Information about potential risks

- Include safety guidance within the new Design Guidelines
- Post information online and on trails to allow users to evaluate their own risk
- Include safety upgrades as a priority for trail upgrade planning





ENVIRONMENTAL MANAGEMENT



Plan and manage recreational trails in a way that respects the natural environment.

RESOURCING

STAFF TIME

WHY IS THIS RECOMMENDED?

Recreational trails typically occur in natural areas


- Opportunities for environmental management:
 - » Formalizing or closing unsanctioned trails
 - » Maintenance
 - » Design guidelines
 - » Code of conduct
 - » Interpretive information
 - » Stewardship opportunities

Include environmental

ACTIONS TO TAKE

management considerations within the new Design Guidelines

- As part of maintenance planning, identify / upgrade trails that have existing environmental impacts
- Communicate information about appropriate use and regulations





Develop a trails network that accommodates both dogowners and non-owners and protects the environment.

RESOURCING


\$

<50K

WHY IS THIS RECOMMENDED?

- ► Current practice is for dogs to be on-leash in all areas, except designated off-leash areas
- Community input suggest dog exercise is a top recreational activity and there is an interest for off-leash trails
- Accommodating pets on trails must be balanced with safety and environmental management

- Seek to pilot 1 designated dog off-leash trail and monitor
- Incorporate dog
 management within code of
 conduct information





VOLUNTEERS & ORGANIZATIONS



Consider opportunities to engage organizations and individuals in support of the recreational trails network.



WHY IS THIS RECOMMENDED?

Volunteer programs can have many benefits, but are only successful when there ares sufficient resources to run them

► Trail stewardship can be attractive to volunteers

- Consider recreational trails volunteer opportunities within an overall parks volunteer plan / program (per the Parks Master Plan)
- Meet with SD23 to discuss programs that use the network and identify opportunities for collaboration
- Continue to support community-led efforts (e.g., GBTAPS, WKTC)





MOUNT BOUCHERIE TRAILS



Consider opportunities to support ongoing management of trails throughout Mount Boucherie.

RESOURCING \$\$

\$50K - \$100K

WHY IS THIS RECOMMENDED?

The City owns and manages Mount Boucherie Park and has recently secured and developed additional connections to the park trails

- ► A portion of the summit and slopes are Crown land with informal, unmaintained trails
- ► There is high public interest in continued preservation of natural areas and trails
- Potential for collaborations

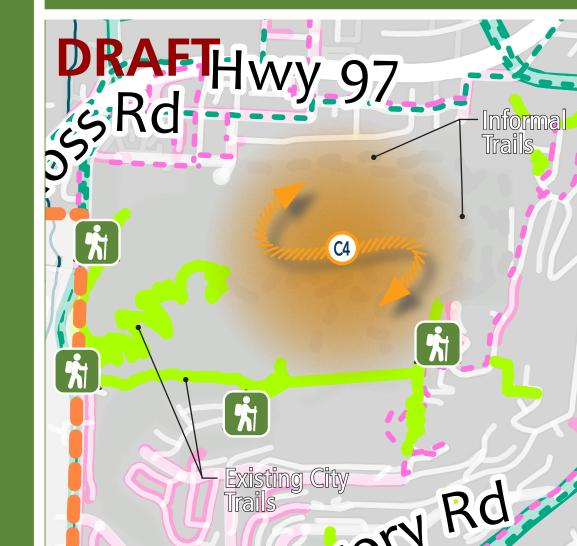
ACTIONS TO TAKE

- Undertake re-routing and improvements on Andesite Grinder Trail (City trail)
- Engage with the Province and partners regarding ongoing management of the informal trails

PROPOSED TRAIL TYPE & RATING









SUPPORT FOR CROWN LAND TRAILS INITIATIVES



Continue to support others interested in applying for Section 57 Authorizations to manage trails within Crown Land areas.



WHY IS THIS RECOMMENDED?

The Crown Land trails networks in the hillsides above West Kelowna are a valued recreational amenity

- ► Others (non-profits) operate select authorized networks for recreational trail use including Smith Creek Trails and Rose Valley Trails
- ► The City plays a supporting role through contributions and support for trailheads and signage

ACTIONS TO TAKE


- Consider opportunities to support others in processes to formalize key existing informal Crown land trails
- Potential areas of community interest:
 - » McDougall Rim Trails
 - » Carrot Mountain Trails
 - » Powers Creek Trails
 - » Drought Mountain Trails
 - » Connections between Smith Creek and Rose Valley neighbourhoods

PROPOSED TRAIL TYPE & RATING











Continue to support partners interested in developing and managing recreational trails that benefit West Kelowna residents.



WHY IS THIS RECOMMENDED?

West Kelowna residents have access to trails that are owned and managed by partners including the Regional District of Central Okanagan

- Community input indicates a desire for enhanced linkages into existing networks
- Coordination with others will support recreational trails connectivity in the City

ACTIONS TO TAKE

- Review existing partnership agreements
- Support implementation of regional or other initiatives
- ► Participate in collaborations with partners that have trails connectivity interests
- Potential areas of community interest:
 - » Glen Canyon connectivity
 - » Waterfront connectivity

PROPOSED TRAIL TYPE & RATING



