









COUNCIL UPDATE July 9, 2024

PRESENTATION OUTLINE

- Process Update
- Round 2 Engagement Summary + Recommended Plan Updates
- Next Steps & Questions



PROCESS UPDATE



ROUND 2 ENGAGEMENT SUMMARY **DRAFT PLAN REVIEW**

How input was received in Spring 2024



ROUND 2 ENGAGEMENT SUMMARY WHAT WE ASKED



Key Questions

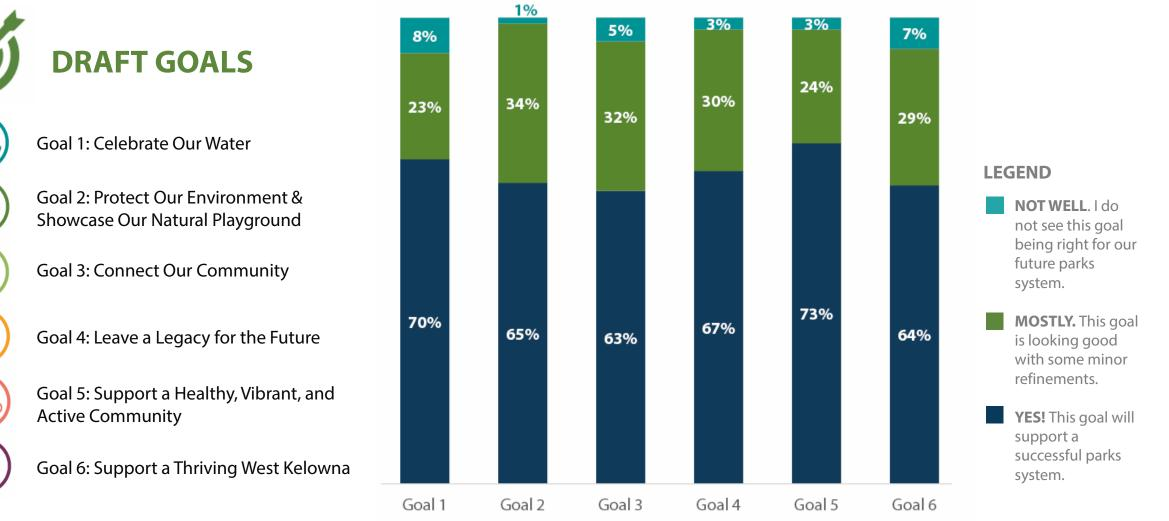


- 1. Support for Draft Goals
- 2. Support for Draft Recommendations
- 3. Top Priorities



ROUND 2 ENGAGEMENT SUMMARY PARKS FEEDBACK





ROUND 2 ENGAGEMENT SUMMARY PARKS FEEDBACK





DRAFT RECOMMENDATIONS

Top 6 draft recommendations participants rated with the highest level of support (%)

- **Q3** Major Park Acquisition Planning **73%**
- 2 15 Waterfront Access and Amenities 69% -
- 3 L1- Gellatly Bay Recreation Area 66%
- 4 **Q2** Parkland Targets **65%**
- 5 Q1 Park Operations Resourcing 62%
- I1 Athletic Fields 57% -



TOP PRIORITIES

Directions that participants identified as wanting to see happen first

- 1 I3 Courts
 - L3 Mar Fee Sports Complex
 - I5 Waterfront Access and Amenities
- 4 I1 Athletic Fields
 - **I10** Comfort Amenities (Shelters & Washrooms)

ROUND 2 ENGAGEMENT SUMMARY PARKS FEEDBACK



Parkland Quantity & Quality Recommendations

- Parkland acquisition to parallel growing community
- More resources for park maintenance
- Neighbourhood parks in all neighbourhoods

Location-Specific Recommendations

- More waterfront access and amenities focusing on Gellatly Bay Recreation Area
- Mar Fee Sports Complex development
- Consideration of the former landfill for park

Service Delivery Recommendations

DISCUSSION

THEMES

- Sustainable park development and operations
- More monitoring to discourage negative activities
- Public communication for education and use
- Accessible parks for all ages and abilities
- More partnerships and volunteer support


Park Improvement Recommendations

- High quality athletic fields
- ► Natural, creative, and inclusive playgrounds
- More pickleball courts to meet demand
- More off-leash dog areas in balance with nondog owner considerations
- More comfort amenities especially in busy areas
- Improved connectivity to access parks

DRAFT PARKS MASTER PLAN UPDATES



City of West Kelowna Parks Master Plan DRAFT - April 2024



PARKS MASTER PLAN UPDATES PARK ANALYSIS & MAPPING UPDATES





- Current analysis based on 2021 data
- Growth is exceeding past projections
- Update Park Analysis to reflect current BC Stats estimates (2023 pop: 40,715)
 - Parkland Supply Analysis
 - Provision Benchmarking
 - Neighbourhood Analysis (distribution)

MAPPING UPDATES

- Updates to Active Parks Map based on feedback about what is considered "active"
- ► Active Parks will:
 - INCLUDE developed/partially developed Community Parks, Neighbourhood Parks, Athletic Parks, Waterfront Parks, and Regional Parks
 - EXCLUDE Natural Areas, Linear Parks, and other parkland that is not developed with active amenities



Q2 Parkland Targets (p.69)

What we heard

- Analysis and targets should reflect current state of rapid growth
- Active Parks analysis should reflect refined definition of "active"

Recommended Plan Updates

- Update Target 1: All Municipal Parkland to reflect refined population data
- Update Target 2: Active Municipal Parkland and Target 4: Active Park Access to reflect updated "active" park definition



12 Playgrounds (p.89)

What we heard

More emphasis on providing a variety of play experiences including inclusive play, nature play, and sensory play throughout the City

Recommended Plan Updates

Amend Action I2.2 Add one new neighbourhood playground every 3-4 years in underserved areas with consideration for increasing varied play experiences.



13 Courts (p.93)

What we heard

Strong advocacy for increasing pickleball provision in the City

Recommended Plan Updates

Add Action I3.4 Seek opportunities to incorporate pickleball facilities within future park plans, including the Mar Fee Sports Complex Park Plan (see L3), Kinsmen Park plan (see L4) and/or Wild Horse Park Plan (see L6).



14 Outdoor Ice Skating Venue (p.93)

What we heard

Lower prioritization of an ice skating venue compared with other community priorities

Recommended Plan Updates

- Shift Action I4.1 from Short- to Medium-Term Undertake a feasibility study to confirm a preferred approach, location, concept design, capital cost, and operational cost for an outdoor ice skating venue.
- Shift Action I4.2 from Medium- to Long-Term Develop the preferred outdoor ice skating venue.



I6 Rolling Activities (p.104)

What we heard

Interest in increasing hours of use for the existing skateboard park (especially in shoulder seasons)

Recommended Plan Updates

Add Action 16.4 Consider lighting at the existing Memorial Park skateboard facility to extend hours of use, with careful consideration of safety, CPTED, and desired hours of use.

ROUND 2 ENGAGEMENT SUMMARY TRAILS FEEDBACK



ORAFT GOALS

Goal 1: Create a well-connected and accessible network

Goal 2: Support varied, year-round recreation

Goal 3: Create opportunities for all ages, abilities, and lifestyles

Goal 4: Increase quality and management

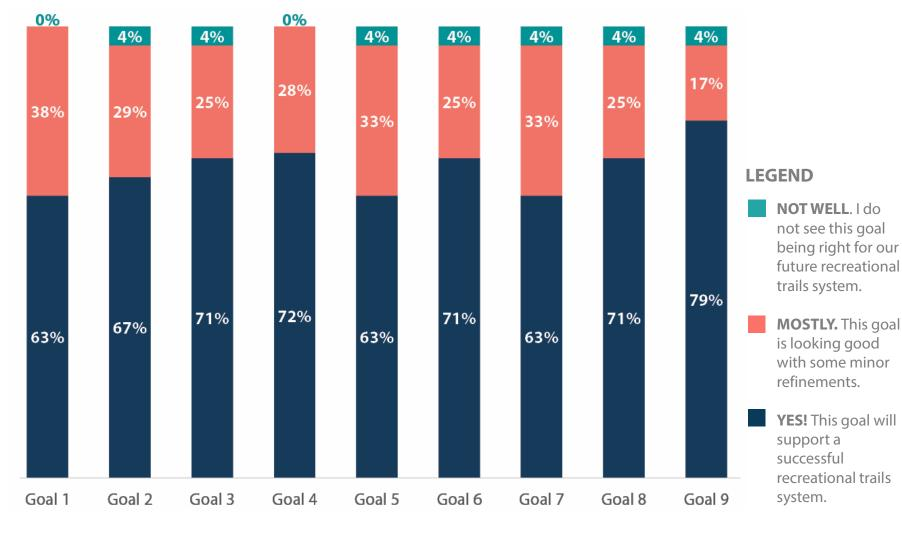
Goal 5: Enhance wayfinding and code of conduct information

Goal 6: Balance protection with public access

Goal 7: Increase responsible trails use

Goal 8: Encourage trail stewardship

Goal 9: Pursue partnerships



ROUND 2 ENGAGEMENT SUMMARY TRAILS FEEDBACK





DRAFT RECOMMENDATIONS

Top 6 draft recommendations participants rated with the highest level of support (%)



TOP PRIORITIES

Directions that participants identified as wanting to see happen first

C2 - Waterfront Trail 86% - 1 C7 - Support for Other Crown Land Initiatives
 C7 - Support for Other Crown Land Initiatives 80% - 2 M4 - Pets on Trails
 M1 - Environmental Management 80% - 3 C4 - Mount Boucherie Trails
 C8 - Support for Partner Trail Initiatives 76%
 M2 - Trail Maintenance 74%
 C4 - Mount Boucherie Trails 64% - 6 P2 - Asset Management & Resourcing

ROUND 2 ENGAGEMENT SUMMARY TRAILS FEEDBACK



Trail Planning & Development Recommendations

- Enhance and protect the recreational trail network
- Distribute recreational trails throughout West Kelowna
- ► Improve trail amenities
- Improve access and connectivity
- Provide more wayfinding and signage including digital options
- Provide a range of trail ratings including fully accessible trails and more challenging trails
- Improve safety on recreational trails
- Consider how to allow continued access by motorized uses into the backcountry

Trail Management Recommendations

- Protect and enhance trail environments
- Improve overall trail maintenance
- Manage conflicts on trails with trail use guidelines, public eduction, and enforcement
- Accommodate both dog-owners and non-dogowners' enjoyment
- Work with partners and volunteers

Capital Project Recommendations


- Prioritize Waterfront Trail extension
- Prioritize Flume Trail development
- Support others working to enhance the broader recreational trail network



DRAFT RECREATIONAL TRAILS MASTER PLAN UPDATES



City of West Kelowna Recreational Trails Master Plan DRAFT - April 2024



RECREATIONAL TRAILS MASTER PLAN UPDATES MAPPING UPDATES



MAPPING UPDATES

- Update mapping to improve legibility of sidewalk reference linework
- Add note to clarify that sidewalks and active transportation routes in the *Recreational Trails Master Plan* mapping are for context only. The *Transportation Master Plan* is the primary reference for these routes



RECREATIONAL TRAILS MASTER PLAN UPDATES

M3 Trail Use Guidelines & Codes of Conduct (p.54)

What we heard

The growing use of electric-powered devices (e.g., e-bikes, escooters, etc.) will increasingly affect recreational trails

Recommended Plan Updates

Add background context on evolving technologies and potential impacts such as speed/interface with other user groups, impacts to infrastructure, enforcement, etc.

REC TRAILS MASTER PLAN

Add Action M3.3 Continue to monitor emerging trends in trail user technologies (e.g., eassist, e-bikes, etc.) and research and consider policy updates accordingly.

NEXT STEPS

July 2024
 Finalization of Plans

 August 2024
 Final Master Plans to Council



